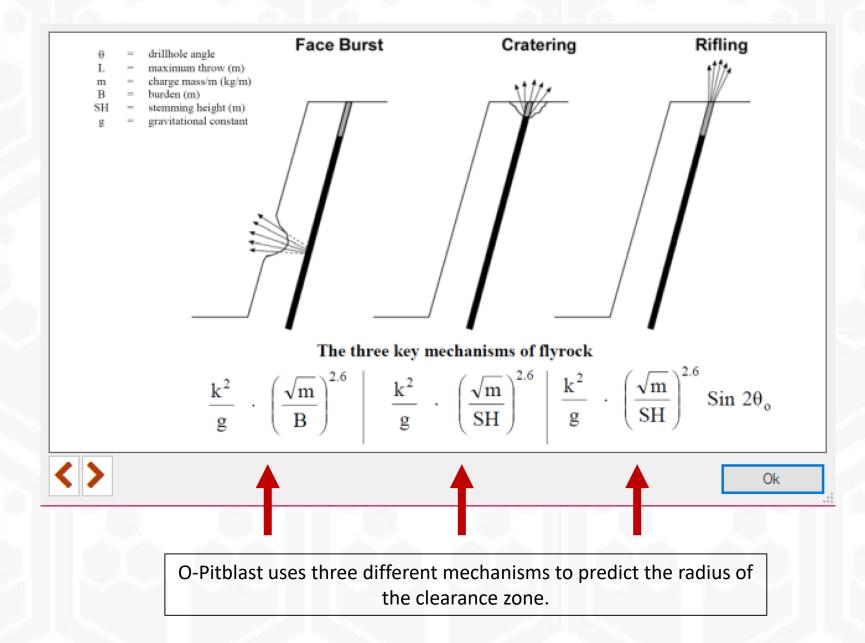
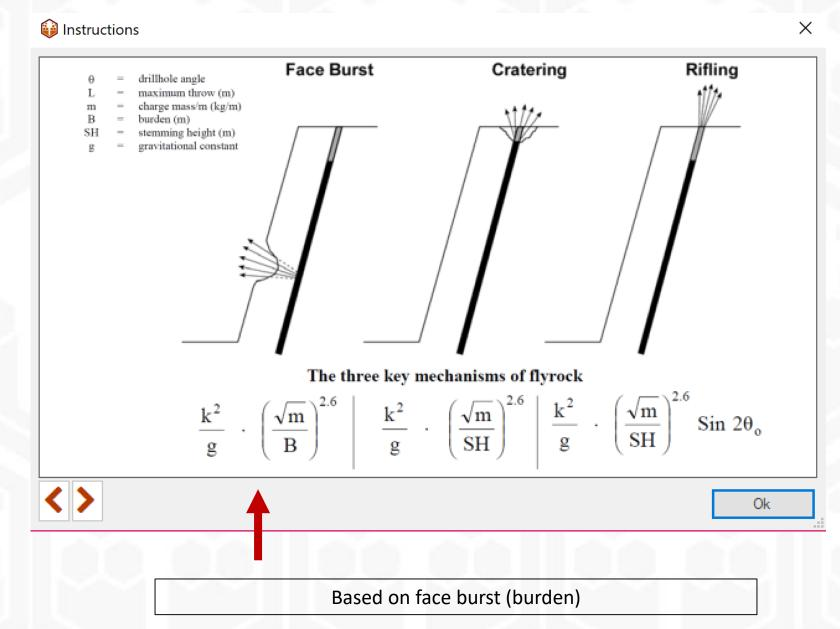
Flyrock model manual

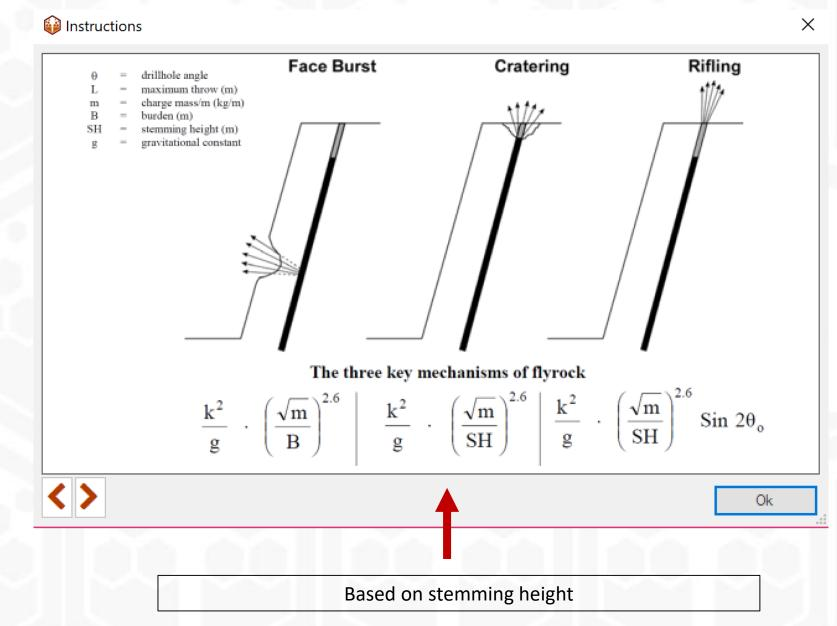
Instructions: models for flyrock



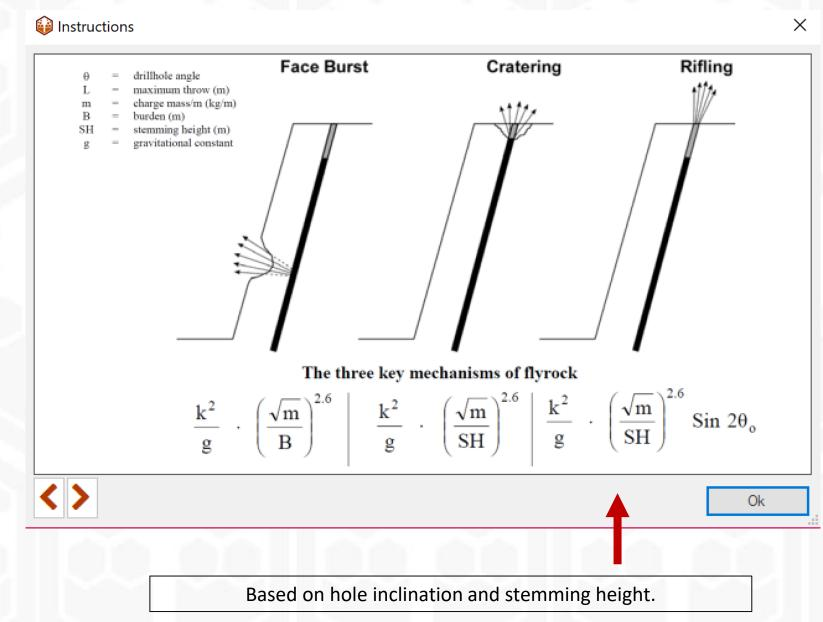
1st model



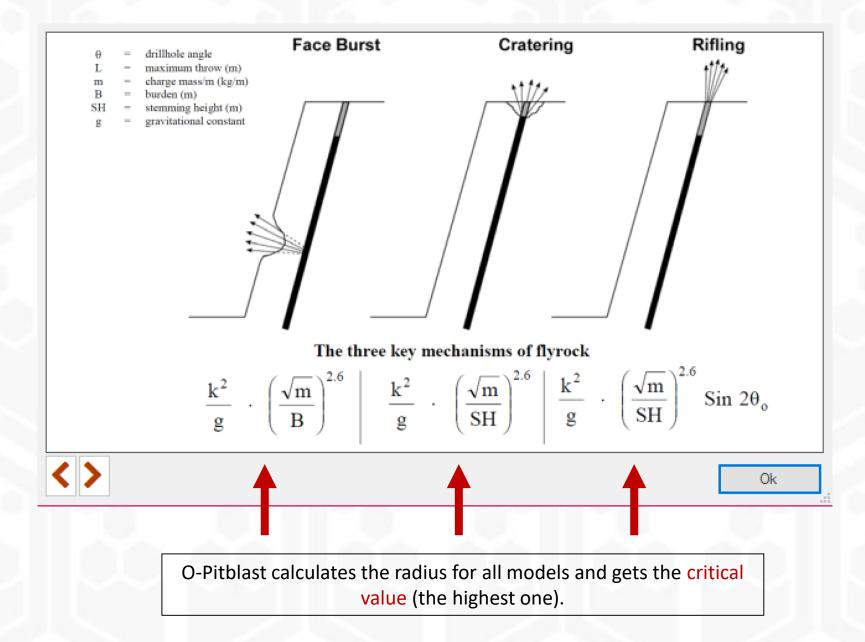
2nd model



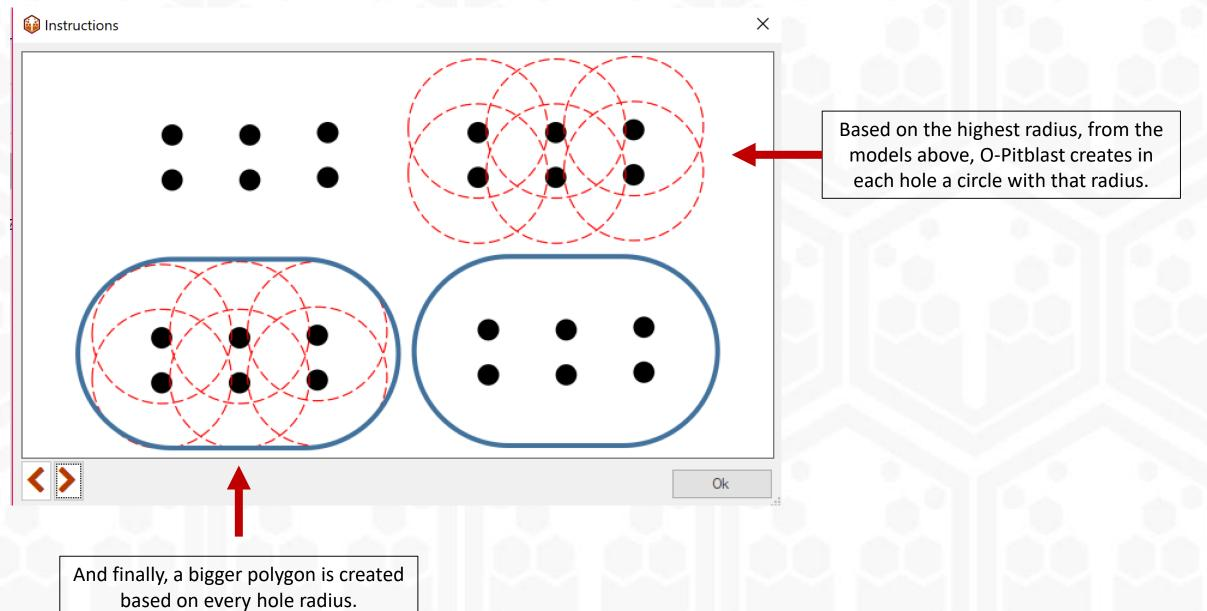
3rd model



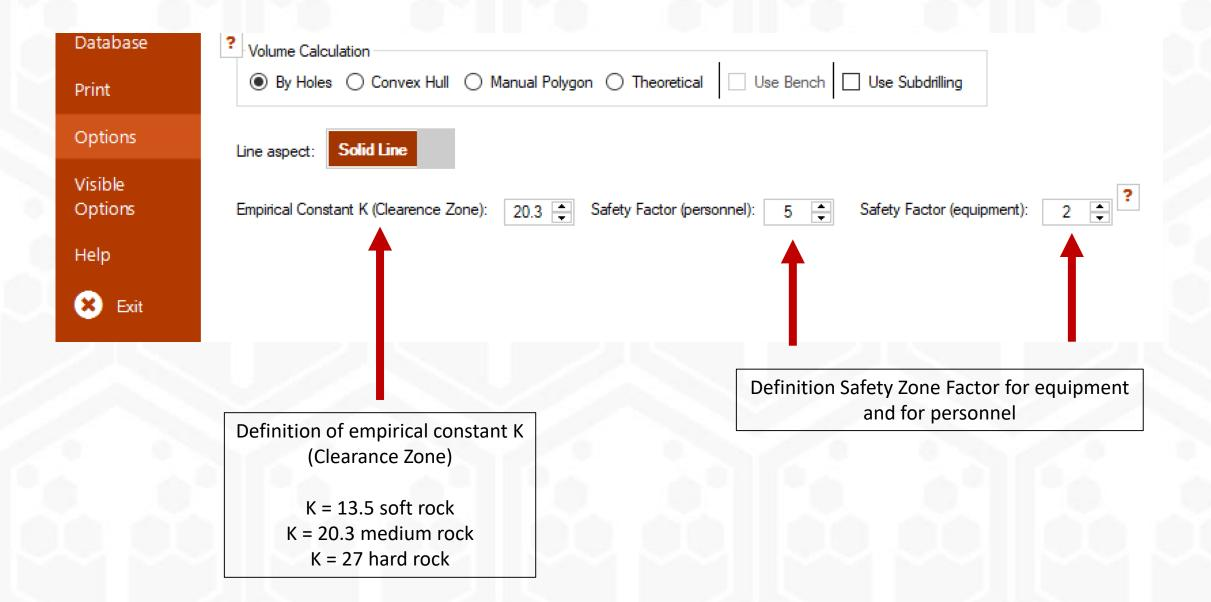
Choosing critical value from the 3 models



Polygon area



Define your parameters



Clearance zone: Map Module

